## THE STATE OF TEXAS

## COUNTY OF WINKLER

)

)

On this the 27<sup>th</sup> day of January, 2014, the Commissioners' Court of Winkler County, Texas, met in Special Term of Court at the Courthouse in Kermit, Texas, with the following members present, to-wit:

Bonnie Leck	County Judge
Billy Stevens	Commissioner, Precinct No. 1
Robbie Wolf	Commissioner, Precinct No. 2
Randy Neal	Commissioner, Precinct No. 3
Billy Ray Thompson	Commissioner, Precinct No. 4
Shethelia Reed	County Clerk and Ex-Officio Clerk of Commissioners' Court

constituting the entire Court, at which time the following among other proceedings were had:

At 9:00 o'clock A.M. Judge Leck called the meeting to order and asked for matters of business from the audience.

Following discussion with Gary Smith from GrantWorks, Inc., a motion was made by Commissioner Neal and seconded by Commissioner Thompson to approve Court Order creating a County Energy Transportation Reinvestment Zone (CETRZ), establishing a Base Year and appointing the Advisory Board; which motion became an order of the Court upon the following vote:

# STATE OF TEXAS

COUNTY OF WINKLER

## ORDER AUTHORIZING THE CREATION OF A COUNTY ENERGY TRANSPORTATION REINVESTMENT ZONE KNOWN AS

§ §

Ş

## WINKLER COUNTY ENERGY TRANSPORTATION REINVESTMENT ZONE NO. 1

## ESTABLISHING A BASE YEAR FOR AD VALOREM TAX VALUES, CREATING AND STATING THE TERMS AND DUTIES OF THE WINKLER COUNTY ENERGY TRANSPORTATION REINVESTMENT ZONE ADVISORY BOARD, AND ESTABLISHING AN AD VALOREM INCREMENT ACCOUNT

BE IT REMEMBERED, that the Commissioners' Court of Winkler County, Texas, prior to this date, has provided public notice by publication in a newspaper of general circulation in the county to be printed not less than seven (7) days prior to a public hearing, and after conducting said public hearing as required by §222.1071 of the Texas Transportation Code on the 9th day of December, 2013, the Commissioners Court of Winkler County, Texas does hereby:

- 1. Make a formal determination that Winkler County is affected by oil and gas exploration and production activity including increased heavy truck traffic on county maintained roads; and
- 2. Further determine that Winkler County would benefit from the availability of funds provided by the State of Texas pursuant to the provisions of Chapter 256 of the Texas Transportation Code; and
- 3. The creation of a County Energy Transportation Reinvestment Zone would promote the public safety, facilitate the improvement, development or redevelopment of the property within the zone and enhance the County's ability to sponsor transportation projects within the county funded by said zone.

IT IS THEREFORE ORDERED, ADJUDGED AND DECREED that the Commissioners' Court of Winkler County, Texas, hereby establishes and creates a County Energy Reinvestment Zone No. 1 as authorized by Chapter 222 of the Texas Transportation Code, such Zone to be titled as Winkler County Energy Transportation Zone No. 1 and operated in compliance with said Chapter, and the Commissioners' Court further designates the contiguous territory, described in Exhibit A and depicted in Exhibit B, attached hereto and incorporated herein by this reference, as the zone in which the captured appraised value of real property within the zone shall be used to determine the tax increment funds to be devoted to transportation infrastructure projects in accordance with Chapter 222 of the Texas Transportation Code.

IT IS FURTHER ORDERED, ADJUDGED AND DECREED that the base year for purposes of determining the subsequent tax increment for the Winkler County Energy Transportation Reinvestment Zone No. 1 shall be the year of 2014, being the current tax year of adoption of this Order, on the 27<sup>th</sup> day of January, 2014.

In this regard, it is the FURTHER ORDER OF THIS COMMISSIONERS' COURT that an Advisory Board for the Winkler County Energy Transportation Reinvestment Zone No. 1 is hereby created whose members shall serve for two (2) year terms and whose successors may be appointed by the Commissioners Court as their terms expire or as vacancies may occur from time to time. The Advisory Board for the Winkler County Energy Transportation Reinvestment Zone No. 1 shall not be entitled to receive compensation for service on the board nor entitled to reimbursement for expenses incurred in performing services as a member of the Advisory Board. The Advisory Board shall perform such tasks or functions as provided by law and as the Commissioners' Court may from time to time require of the Advisory Board. The Advisory Board shall provide comment to the Commissioners' Court regarding the establishment or development of plans and expenditure of funds from the Tax Increment Account established to benefit Transportation Infrastructure Projects within the county funded by the zone created by this Order. Such recommendations shall be duly considered by the Commissioners Court but are not binding upon the Commissioners Court.

Members of the Advisory Board are:

David McDaniel	Oil & Gas Company Member 1
Alex Weid	Oil & Gas Company Member 2
Martin Garcia	Oil & Gas Company Member 3
J. J. Hefner	Public Member 1
Robert Scogin	Public Member 2

IT IS FURTHER ORDERED, ADJUDGED AND DECREED that the Winkler County Treasurer shall establish a suitable interest bearing account, to be known as the Winkler County Energy Transportation Reinvestment Zone No. 1 Tax Increment Account, and that such funds as may be accrued, pursuant to the provisions of  $\S222.1701$ , Texas Transportation Code, shall be deposited annually into said account together with such other and sundry funds as may be allocated to the said tax increment account by the Commissioners' Court of Winkler County, Texas. Such funds may only be expended in compliance with Section 222.1071 (i) and (j), of the Texas Transportation Code and only by separate Order of the Commissioners' Court.

3

The Winkler County Energy Transportation Reinvestment Zone No. 1 shall take effect immediately on adoption of this order, shall remain in full force and effect for the initial term of ten (10) years from the date of formation, and shall terminate on December 31 of the tenth ( $10^{\text{th}}$ ) year after designation of the zone unless terminated earlier or extended for a period not to exceed five (5) years by an act of the County Commissioners' Court in conformity with law.

Read and adopted this 27<sup>th</sup> day of January, 2014 by a vote of 5 ayes and 7 nays.

Bonnie Leck

Winkler County Judge

Billy Stevens ecinct 1

Randy N

Commissioner, Precinct 3

TEST. ς Shethelia Reed

Winkler Cousty Clerk

Robbie ∕oĬf


Commissioner, Precinct 2

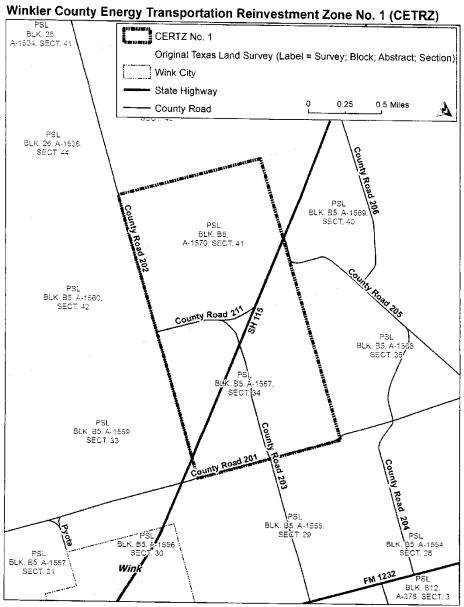
Billy Ray Thompson

Commissioner, Precinct 4

EXHIBIT A Description of Zone Boundaries

The property included within the proposed Zone comprises an area located entirely within the County and encompasses approximately 1,283 acres. The Zone is more accurately described as Original Texas Land Survey PSL, Block B5, Section 41, Abstract 1570; and Original Texas Land Survey PSL, Block B5, Section 34, Abstract 1567; and the entire rights-of-way of County Roads 201 and 202 adjacent to the aforementioned properties.





Following discussion, a motion was made by Commissioner Neal and seconded by Commissioner Stevens to approve the Transportation Infrastructure Fund (TIF) road improvement priority plan, including estimated costs for each road to be submitted in the Application and authorizing the County to submit the application to the Texas Department of Transportation (TxDOT); which motion became an order of the Court upon the following vote:

# 01-27-2014

28	19	18	77	ō	; ;				- 1	- F	<b>1</b> CR	9 CR	8 CR		1	E			2.07	-	Your Coun	EX.#2 CR 1041	EX.#11 CR 2	Examples.	Project Priority Numbe r			1
											CR 208 1	CR 133	CR 101					CR 306	CR 409	CR ZII	ty's Prioritize	1041			Roadway Name or Designation		Yes or No No Countywide	
							IN IO EAS	105	R 402		Entire Road	ž	State Line					From Curve - West 1	& 2	CR 202 to CR 203	Your County's Prioritized Project List	lo CR 1051	From Main Street to 2 2* Ov miles East of Driller Drive repair		Project Limits	PROJECT INFORMATION	County is an "economic NOTE: A list of FY 2014 E , TXDOT to each county, an	
					-		4,8 Miles - Seal Coat	1:000 NINCS - FAVILING ZHUNUING	1 058 Miles - Daving 2 course	3 345 Miles Seal Cost	3 9 Miles Seel Cost	4.42 Miles Seal Coat	10 Miles Seal Coat	2.93 Miles Seal Coat	2 Miles Paving 2 course	1.3 Miles Paving 2 Course	3.852 Miles - Seal Coat	1 Mile 2-course Paving	1.8 miles 2 course paving	.7 Mites - 2 Course Paving		Add gravel and re-grade county road due to heavy truck use	2" Overlay and spot base repair		Scope / Type of Work	MATION	County is an "economically disadvantaged county" as determined by Transportation Code 222.063. NOTE: A list of FY 2014 Economically Disadvantaged Counties was provided for in the notice of the request for applications sent by TxDOT to each county, and can also be found at http://ftp.dot.state.tx.us/pub/bdot-info/energy/edc-2014.pdf.	
							2-lane Rural			_					- 1	2-lane Rural	2-Jane Rural	2-lane Rural	2-íane Rural	2-lane Rural		2-lane Rural	2-lane Rural		Type of Facility	EXISTING	s determined by unties was provio .dot.state.tx.us/p	
							Asphalt	Calicite	Aspnait	Asphalt	Annhalt .	Asphalt	Asphalt	Asphalt	Caliche	Caliche	Asphałt	Caliche	Caliche	Caliche		Un-surfaced	Asphalt		Existing Surface	EXISTING ROADWAY	y Transportatii ded for in the n bub/txdot-info/e	
							County Forces	County Forces	County Forces	County Forces	1	County Farces	County Forces	County Forces	County Forces	County Forces	County Forces	County Forces	County Forces	County Forces		County Forces	Competitive Bid		Competitive Bid or County Forces?	IMPLEN	on Code 222.053 blice of the reque nergy/edc-2014.p	
							6/2014	6/2014	6/2014	6/2014		6/2014	6/2014	6/2014	6/2014	6/2014	6/2014	6/2014	6/2014	6/2014		05/2014	09/2014		Proposed Begin Construction Date (Mo./Yr.)	IMPLEMENTATION SCHEDULE	st for application off.	
							6/2016	9102/9	6/2016	6/2016		6/2016	6/2016	6/2016	6/2016	6/2016	6/2016	6/2016	6/2016	6/2016		07/2014	06/2015		Proposed End Construction Date (Mo./Yr.)	HEDULE	is sent by	
•••••	•	** •	<i>,</i>	•• -	<del>ب</del> ه ب	<del>ب</del>	\$ 12,000	\$ 6,348				[					\$ 9.630	\$ 6,000	_	\$ 4,200		\$	\$ 50,000		Engineering		L]	
# #				, ,	, s	\$	\$	\$				() (				•••	69	•	4 <b>4</b>	69		<del>69</del>	\$ 20,000		ROW/Utilities	ESTI	_	
* •					-	<del>د</del> ه •	\$ 240,000	\$ 126,960	167,250	110,000		221 000	500 000	146.500	156 000	156 000	\$ 192.600	\$ 120,000	_	S 64,000		\$ 250,000	\$ 1,680,000		Construction	IMATE	TxDOT District:	
A 14	,			'	-		\$ 252,000	\$ 133,308		115,500	205,000	232.050	525,000	153.825	163 800	163 800	S 202 230	\$ 126,000		\$ 88,200		\$ 250,000	\$ 1,750,000		Estimated Total Project Cost		Q	
	,		1	•	\$		\$ 201,600	\$ 106,646	140,490	92,400	100,010	185 640	400 000	123.060	131 040	131.040	\$ 161.784	\$ 100,800		\$ 70,560		\$ 200,000	\$ 1,400,000		State Share	FUNDING	Odessa	
// ·	,	× €		5	\$	\$	\$ 50,400	\$ 26,662	Ł	\$ 23,100		\$ 46.410					\$ 40,446	\$ 25,200		\$ 17,640		\$ 50,000	\$ 350,000		County Share	JING	-	

Following discussion, a motion was made by Commissioner Neal and seconded by Commissioner Thompson to approve an Amended Annual County Commissioners' Road Report; which motion became an order of the Court upon the following vote:

PRECINCT NO. 1 §

## ANNUAL ROAD REPORT


- Condition of each road, culvert, and bridge in the precinct and the primary cause of any road, culvert or bridge degradation: See Attached Forms.
- Amount of money necessary for maintenance of the precinct roads during the next fiscal year: \$\_379,133.62
- 3. Number of traffic control devices in the precinct defaced or torn down: 15
- 4. Any new road that should be opened in the precinct: <u>No</u>
- Any bridges, culverts, or other improvements necessary to place the precinct roads in good condition, and the probable cost of the improvements: \$<u>N/A</u>\_\_\_\_

Submitted by the undersigned on this  $23^{cd}$  day of January, 2014.

Commissioner Billy Stevens \_\_\_, Precinct \_\_1 Signature:

Subscribed and sworn to, before me, the undersigned authority, this  $23^{rd}$  day of <u>January</u>, 20<u>14</u>.

Notary Public



Printed Name: <u>Vida M. Simpson</u> My commission expires: <u>July 14, 2015</u>

		LUUNIT OF WINKLER LUWIWISSIONERS RUAD REPORT PRECINCT NUMBER: 1	R: 1		
List of County Roads	Road	Cause of Degradation	Culvert	Bridges	Length of
by Name and/or	Condition		Condition	Condition	Road in 10th
Number	(Good, Fair,		(Good, Fair,	(Good, Fair,	Miles
	Poor)		Poor)	Poor) Poor)	
Campbell	Poor	Normal traffic - degradation due to age of road	N/A	N/A	0.3
Catclaw	Poor	Normal traffic - degradation due to age of road	N/A	N/A	0.1
		Much shoulder degradation. Several areas of ruts and numerous			
		potholes throughout the 13 miles. Heavy oil tanker and frac truck traffic.			
		Needs several signs (2 cattle crossing; stop ahead) Cracks down middle of		-	
County Road 101	Poor	pavement. Pavement coming apart.	N/A	N/A	14.0
County Road 102	Good	Paved, good shape- little to no traffic. Golf course road	N/A	N/A	11
		Caliche road. Numberous washboard areas and ruts from heavy truck			
		erosion. Caliche is thin from traffic blading. Sign needed: stop ahead,			
County Road 103	Poor	cattle crossing, CR 103.	N/A	N/A	8.1
		.4 miles paved. Fair condition, slight shoulder damage. 1.8 miles caliche.			
County Road 104	Fair	Washboard ruts and thin caliche due to blading. Signs okay.	N/A	N/A	2.2
		Caliche -moderate to severe ruts in caliche due to heavy truck traffic.			
County Road 105	Poor	Dirt on road due to wind in spring.	N/A	N/A	2.0
		Shoulder of road for entire length degrading due to heavy volume of	_		
		traffic. Pavement thin in areas and rutted. Also, numerous cracks down			
County Road 107	Poor	middle of road.	N/A	N/A	7.2
		Severe shoulder deterioation, ruts in pavement and a few potholes. This			
		is caused by heavy truck traffic of all kinds. Needs new CR 133 sign and			
County Road 133	Poor	post.	N/A	N/A	2.6
		Paved. Severe shoulder degradation due to over-weight trucks. Severe			
		pavement wear (ruts) due also to over-weight loads. Needs repaving.			
County Road 301	Poor	Needs new stop sign and CR 301 sign.	N/A ∫N	N/A	2.9
		Paved. Severe shoulder degradation due to over-weight trucks. Needs			
	<u> </u>	new CR 302 sign and pole. Area of numerous potholes. Areas of cracking			
County Road 302	Poor	down middle of road.	N/A N/A	N/A	2.9
					ľ

8

COUNTY OF W	INKLER CO	COUNTY OF WINKLER COMMISSIONERS' ROAD REPORT PRECINCT NUMBER: 1	?: 1		
List of County Roads	Road	Cause of Degradation	Culvert	Bridges	Length of
by Name and/or	Condition		Condition	dition	Road in 10th
Number	(Good, Fair,		Good, Fair,	(Good, Fair, Good, Fair,	Miles
	Poor)		Poor)	Poor)	
		Caliche. Severely rutted due to heavy traffic, numerous mud holes.			
County Road 304	Paor	Needs two (2) CR 304 signs.	N/A	N/A	1.0
		Paved. Several areas of shoulder degradation. Has several pothole areas.			
		Caused by frac trucks and other heavy vehicles. Needs new CR 305 sign		-	
County Road 305	Poor	and 2 posts.	N/A	N/A	0.7
		Paved-east truck route. Severe shoulder degradation and numerous			
County Road 313	Poor	potholes and ruts due to heavy trucks of all kinds.	N/A	N/A	1.6
		Paved-east truck route. Severe shoulder degradation and numerous	_		
County Road 500	Poor	potholes and ruts due to heavy trucks of all kinds.	N/A	N/A	0.2
		Paved-east truck route. Severe shoulder degradation and numerous			
County Road 501	Poor		N/A	N/A	0.2
County Road 502	Poor		N/A	N/A	3.2
County Road 525	Poor	Caliche. Washboard areas and areas of ruts. Needs one (1) CR 525 sign.	N/A	N/A	1.0
Drake	Poor	Normal traffic - degradation due to age of road	N/A I	N/A	0.2
Halley	Fair	Normal traffic - degradation due to age of road	N/A n	N/A	0.3
Hendricks	Fair	Normal traffic - degradation due to age of road	N/A	N/A	0.3
Kermit	Poor	Normal traffic - degradation due to age of road	N/A	N/A	0.3
Perry	Fair	Normal traffic - degradation due to age of road	N/A N	N/A	0.4
Wright	Poor	Normal traffic - degradation due to age of road	N/A N	N/A	0.3

PRECINCT NO. 2

## ANNUAL ROAD REPORT

§

- 1. Condition of each road, culvert, and bridge in the precinct and the primary cause of any road, culvert or bridge degradation: See Attached Forms.
- Amount of money necessary for maintenance of the precinct roads during the next fiscal year: \$ 262,501.84
- 3. Number of traffic control devices in the precinct defaced or torn down: \_\_\_\_\_
- 4. Any new road that should be opened in the precinct: <u>No</u>
- Any bridges, culverts, or other improvements necessary to place the precinct roads in good condition, and the probable cost of the improvements: \$<u>13,815.89</u>

Submitted by the undersigned on this 21st day of January , 2014 .

Commissioner Robbie Wolf \_\_\_, Precinct \_\_\_2\_\_\_ Signature: ŀ

Subscribed and sworn to, before me, the undersigned authority, this  $2!^{s+}$  day of January, 2014.

di Notary Public

Printed Name: Vida M. Simpson

My commission expires: July 14, 2015

		COORT OF WIRKER COMMINISSIONLAS AGAD REPORT FRECINCT NUMBER: 2	~		
by Name and/or	Condition	Cause of Degradation	Culvert Condition	Bridges	Length of Road in 10th
Number	(Good, Fair, Poor)			(Go   Fair,	Miles
		Shoulder of road for entire length degrading due to heavy volume of			
		traffic. Pavement thin in areas and rutted. Also, numerous cracks down			
County Road 107	Poor	middle of road.	N/A	N/A	0.0
County Road 109	Fair	Fairly good condition. Small areas of shoulder cracking. Needs re-paving.	N/A	N/A	0.7
		Severe shoulder deterioration, ruts in pavement and a few potholes. This			
		is caused by heavy truck traffic of all kinds. Needs new CR 133 sign and			
County Road 133		post.		N/A	1.9
County Road 201		Heavy truck traffic due to oil and gas activity	N/A	Poor	13.5
		riedvy truck traffic due to oil and gas activity	Fair	N/A	3.9
		neavy truck traffic due to oil and gas activity	N/A	N/A	2.0
ľ			N/A	N/A	1.8
	Good	Heavy truck traffic due to oil and gas activity	N/A	N/A	1.8
County Road 206	Poor	Heavy truck traffic due to oil and gas activity	N/A	N/A	1.3
County Road 207	Fair		N/A	N/A	1.5
County Road 208	Fair	Heavy truck traffic due to oil and gas activity	N/A	N/A	2.7
County Road 209	Fair	Heavy truck traffic due to oil and gas activity	N/A	N/A	3.4
County Road 210	Fair	Heavy truck traffic due to oil and gas activity	N/A I	N/A	1.5
			N/A	N/A	0.7
County Road 213	Fair I	Severe shoulder deterioration; needs recoating.	N/A N	N/A	0.1
County Road 214	Fair		N/A	N/A	0.2
		Caliche-numerous ruts, washboard areas and show destruction due to high truck traffin. Several mud holes. Signs needed: two speed huma rises. 1			
County Road 402	Poor		N/A In	N/A	0,2
County Road 410	Fair	Caliche-fair condition. Slight ruts due to moderate traffic.		N/A	0.4
			N/A N	N/A	0.0
Lounty Road 528	Fair	Heavy truck traffic due to oil and gas activity	N/A N	N/A	0.5

COUNTY OF W	INKLER CO	COUNTY OF WINKLER COMMISSIONERS' ROAD REPORT PRECINCT NUMBER: 2	R: 2		
List of County Roads by Name and/or Number	Road Condition (Good, Fair, Poor)	Cause of Degradation	Culvert Br Condition Cor (Good, (G Fair, Poor) Fair	idges hdition hood, , Poor)	Length of Road in 10th Miles
		Paved. Normal to very light truck traffic; alligatoring; needs shoulder	T		
Main	Fair	work.	N/A	N/A	0.3
Pyote	Fair	Normal traffic.	N/A	N/A	0.4
Sweetwater	Fair	Paved. Normal to very light truck traffic.	N/A	N/A	0.0
Tascosa	Fair	Paved. Normal to very light truck traffic.	N/A	N/A	0.0

PRECINCT NO. 3 §

## ANNUAL ROAD REPORT


- 1. Condition of each road, culvert, and bridge in the precinct and the primary cause of any road, culvert or bridge degradation: See Attached Forms.
- 2. Amount of money necessary for maintenance of the precinct roads during the next fiscal year: \$ 79,253.92
- 3. Number of traffic control devices in the precinct defaced or torn down: \_0\_\_\_\_
- 4. Any new road that should be opened in the precinct: <u>No</u>
- 5. Any bridges, culverts, or other improvements necessary to place the precinct roads in good condition, and the probable cost of the improvements: \$\_N/A\_\_\_\_

Submitted by the undersigned on this  $\frac{24\%}{\text{day of }}$  day of  $\frac{3}{20.14}$ , 20.14.

Commissioner Randy Neal \_, Precinct 3 Signature: 01

Subscribed and sworn to, before me, the undersigned authority, this  $24^{14}$  day of  $324^{14}$ ,  $20^{14}$ .

Notary Public



Printed Name: Vida M. Simpson

My commission expires: July 14, 2015

List of County Reads   Read Condition (Good, Fair, Number   Cause of Degradation   Councing County Read 306   Condition Good   Councing Pavel Section   Councing Pavel Section   Councing Pavel Section   Councing Pavel Section   Councing Pavel Section   Councing Pavel Section   N/A   N/A   0.0     County Read 306   Good   Fair, Good, Fair, Good   Pavel Pavel sections in Section   Pavel sections in Pavel sections in pavel in Pavel sections in pavel portion is poor.   N/A   N/A   0.0     County Read 313   Poor   Few pot holes and ruts due to heavy functs of all linds.   N/A   N/A   0.5     County Read 313   Poor   Few pot holes and ruts due to avery higr also functs, and shouler develoanton. This is take to avery higr also functs, and shouler develoanton. This is take to avery higr also functs and ruts me ruts wather and base sense to be failing. The calche portion of the road is rutted with numerous wathoard areas.   N/A   N/A   0.5     County Read 320   Good   Still good, moderate traffic.   N/A   N/A   0.5     Despective   Still good, moderate traffic.   N/A   N/A   N/A   0.1     Despective <td< th=""><th></th><th></th><th>COOMITEOR WINNER COMMINISSIONERS ROAD REPORT PRECINCT NUMBER: 3</th><th>K: U</th><th></th><th></th></td<>			COOMITEOR WINNER COMMINISSIONERS ROAD REPORT PRECINCT NUMBER: 3	K: U		
Number   Poor)   Condition (Good, Fair, Poor)   Condition (Good, Fair, Poor)   Condition (Fair, Poor)   N/A   N/A   N/A   N/A     Road 300   Fair   Caliche is all new and ready to be paved with little work.   N/A	List of County Roads		Cause of Degradation	Culvert	Bridges	Length of
e   FNUT   FNUT   (Good, Fair, Poor)   (Good, Fair, Poor)   (Good, Fair, Poor)   (Good, Fair, Poor)   (Good, Fair, Poor)   (MA   N/A   Poor)   N/A   N/A <th></th> <th>(acces) i sui )</th> <th></th> <th>Condition</th> <th>Condition</th> <th>Road in 10th</th>		(acces) i sui )		Condition	Condition	Road in 10th
e   Foor   Poor   Poor   Poor   Poor     Inhad 306   Good   Still good, moderate traffic.   N/A	numper	roorj		(Good, Fair,	(Good, Fair,	Miles
e   Good   Still good, moderate traffic.   N/A   N/A   N/A     / Road 306   Good   Paved sections in good shape.   N/A				Poor)	Poor)	
Good   Still good, moderate traffic.   N/A   N/A   N/A   N/A     / Road 306   Fair   Caliche is all new and ready to be paved with little work.   N/A	Bellaire					0.0
I pload 306   Good   Paved sections in good shape.   N/A   N/A   N/A   N/A     I Road 306   Fair   Caliche is all new and ready to be paved with little work.   N/A	Bert		Still good, moderate traffic.		N/A	0.0
Pload 306   Fair   Caliche is all new and ready to be paved with little work.   N/A	County Road 306		Paved sections in good shape.		N/A	2.6
Road 307   Poor   Even pot holes. Needs re-paving.   N/A   N/A   N/A     rRoad 313   Poor   Paved -east truck route. Severe shoulder degradatio and numerous potholes and ruts due to havy trucks of all kinds.   N/A   N/	County Road 306		Caliche is all new and ready to be paved with little work.		N/A	1.8
If Road 307   Poor   Few pot holes. Needs re-paving.   N/A   N/A   N/A     If Road 313   Poor   Paved -east truck route. Severe shoulder degradatio and numerous potholes and ruts due heavy trucks of all kinds (pick-ups, dump trucks, of all kinds (pick-ups, dump trucks, water and oil haulers, and drilling equipment). The pavement is coming apart in the middle and in several locations, the road base seens to be failing. The caliche portion of the road is rutted with numerous watboard areas. Many attempts have been made to repair, but traffic flow is too great.   N/A   N/A   N/A   N/A     Road 404   Peoor   great.   N/A			Shoulders of road are deteriorating due to high volume of traffic.		-	
Proad 313   Poor   Paved -east truck route. Severe shoulder degradatio and numerous paved portholes and ruts due to heavy trucks of all kinds.   N/A   N/A   N/A     Paved portholes and ruts due to heavy trucks of all kinds.   Paved portion is poor. Numerous cracks, potholes, and shoulder deterioration. This is due to a very high rate of traffic of all kinds (pick-ups, dump trucks, water and oil haulers, and drilling equipment). The pavement is coming apart in the middle and in several locations, the road base seems to be failing. The caliche portion of the road is rutted with numerous washboard areas. Many attempts have been made to repair, but traffic flow is too   N/A	County Road 307				N/A	0.8
Road 313   Poor   potholes and ruts due to heavy trucks of all kinds.   N/A   N/A     Pared portion is poor.   Numerous cracks, potholes, and shoulder   Pared portion is poor.   Numerous cracks, potholes, and shoulder     International control is poor.   Pared portion is goor.   Numerous cracks, potholes, and shoulder   N/A   N/A     International control is poor.   Pared portion is goor.   Numerous cracks, potholes, and shoulder   N/A   N/A   N/A     International control is due to a poor.   Pared portion of the road is nutred with numerous washboard areas.   N/A			-			
Paved portion is poor. Numerous cracks, potholes, and shoulder deterioration. This is due to a very high rate of traffic of all kinds (pick-ups, dump trucks, water and oil haulers, and drilling equipment). The pavement is coming apart in the middle and in   several locations, the road base seems to be failing. The caliche portion of the road is rutted with numerous washboard areas. N/A N/A   Road 404 Poor great. great. N/A N/A N/A   Road 520 Good Few potholes due to age N/A N/A N/A N/A   Road 520 Good Few potholes due to age N/A N/A N/A N/A   Road 520 Good Few potholes due to age N/A N/A N/A N/A   Good Few potholes due to age N/A N/A N/A N/A N/A   r Good Still good, moderate traffic. N/A N/A N/A N/A N/A N/A   r Good Still good, moderate traffic. N/A N/A N/A 0   r Fair Shoulder damage due to age N/A N/A N/A 0   r Fair			•		N/A	0.5
deterioration. This is due to a very high rate of traffic of all kinds (pick-ups, dump trucks, water and oil haulers, and drilling   equipment). The pavement is coming apart in the middle and in several locations, the road base seems to be failing. The caliche   portion of the road is rutted with numerous washboard areas. N/A N/A   Road 520 Good Few potholes due to age N/A N/A   Good Still good, moderate traffic. N/A N/A N/A   rhompson Good Still good, moderate traffic. N/A N/A N/A   good Still good, moderate traffic. N/A N/A N/A N/A   good Still good, moderate traffic. N/A N/A N/A N/A   good Still good, moderate traffic. N/A N/A N/A N/A   good Still good, moderate traffic. N/A N/A N/A N/A   good Still good, moderate traffic. N/A N/A N/A N/A   good Still good, moderate traffic. N/A N/A N/A N/A   good Still good, moderate traffic. N/A N/A N/A <			Paved portion is poor. Numerous cracks, potholes, and shoulder			
(pick-ups, dump trucks, water and oil haulers, and drilling equipment). The pavement is coming apart in the middle and in several locations, the road base seems to be failing. The caliche portion of the road is rutted with numerous washboard areas. Many attempts have been made to repair, but traffic flow is too great. N/A N/A   Road 404 Poor great. great in the middle and in several locations, the road base seems to be failing. The caliche portion of the road is rutted with numerous washboard areas. N/A N/A   Road 520 Good Few potholes due to age N/A N/A N/A   Road 520 Good Still good, moderate traffic. N/A N/A N/A N/A   Road 520 Good Still good, moderate traffic. N/A N/A N/A N/A   Road 520 Good Few potholes due to age N/A N/A N/A N/A   Road 520 Good Few potholes due to age N/A N/A N/A N/A   Inkler Fair Shoulder damage due to age N/A N/A N/A N/A   Fair Shoulder damage due to age N/A N/A N/A N/A N/A   fair Uittle shoulder damage N/A <td< td=""><td></td><td></td><td>deterioration. This is due to a very high rate of traffic of all kinds</td><td></td><td></td><td></td></td<>			deterioration. This is due to a very high rate of traffic of all kinds			
Proad 404Poorequipment). The pavement is coming apart in the middle and in several locations, the road base seems to be failing. The caliche portion of the road is rutted with numerous washboard areas. Many attempts have been made to repair, but traffic flow is tooN/AN/ARoad 404Poorgreat.N/AN/AN/AN/ARoad 520GoodFew potholes due to ageN/AN/AN/AN/AGoodStill good, moderate traffic.N/AN/AN/AN/AFoodStill good, moderate traffic.N/AN/AN/AN/AFoodStill good, moderate traffic.N/AN/AN/AN/AFoodFew potholes due to ageN/AN/AN/AN/AFrGoodStill good, moderate traffic.N/AN/AN/AN/AFrGoodStill good, moderate traffic.N/AN/AN/AN/AFairShoulder damage due to ageN/AN/AN/AN/AN/AFairShoulder damage due to ageN/AN/AN/AN/AN/ANThe shoulder damage due to ageN/AN/AN/AN/AN/AN/AFairLittle shoulder damage due to ageN/AN/AN/AN/AN/AN/ANorder damageShoulder damageN/AN/AN/AN/AN/AN/ANorder damage due to ageN/AN/AN/AN/AN/AN/ANorder damageShoulder damageN/AN/AN/A <td></td> <td></td> <td>(pick-ups, dump trucks, water and oil haulers, and drilling</td> <td></td> <td></td> <td></td>			(pick-ups, dump trucks, water and oil haulers, and drilling			
Road 404Poorseveral locations, the road base seems to be failing. The caliche portion of the road is rutted with numerous washboard areas. Many attempts have been made to repair, but traffic flow is too great.N/AN/ARoad 404PoorGoodFew potholes due to ageN/AN/AN/ARoad 520GoodFew potholes due to ageN/AN/AN/AN/AGoodStill good, moderate traffic.N/AN/AN/AN/AMonyStill good, moderate traffic.N/AN/AN/AN/AMoodStill good, moderate traffic.N/AN/AN/AN/AGoodFew potholes due to ageN/AN/AN/AN/AFairGoodStill good, moderate traffic.N/AN/AN/APrGoodStill good, moderate traffic.N/AN/AN/AN/APrGoodStill good, moderate traffic.N/AN/AN/AN/APrShoulder damage due to ageN/AN/AN/AN/AN/APrShoulder damage<			equipment). The pavement is coming apart in the middle and in			
Proad 404PoorPortion of the road is rutted with numerous washboard areas.Road 404Poorgreat.N/ARoad 520GoodFew potholes due to ageN/AGoodStill good, moderate traffic.N/AN/AGoodStill good, moderate traffic.N/AN/A/ ThompsonGoodFew potholes due to ageN/AN/AGoodStill good, moderate traffic.N/AN/AN/A/ ThompsonFew potholes due to ageN/AN/AN/AGoodFew potholes due to ageN/AN/AN/ArGoodStill good, moderate traffic.N/AN/AN/ArGoodStill good, moderate traffic.N/AN/AN/ArGoodStill good, moderate traffic.N/AN/AN/ArGoodStill good, moderate traffic.N/AN/AN/ArGoodStill good, moderate traffic.N/AN/AN/ArGoodStoulder damage due to ageN/AN/AN/An DriveFairShoulder damage due to ageN/AN/AN/AN/An DriveFairLittle shoulder damage due to ageN/AN/AN/AN/An DriveFairShoulder damage due to ageN/AN/AN/AN/An DriveFairShoulder damage due to ageN/AN/AN/AN/A			several locations, the road base seems to be failing. The caliche			
Road 404PoorMany attempts have been made to repair, but traffic flow is tooN/AN/ARoad 520GoodFew potholes due to ageN/AN/AN/AGoodStill good, moderate traffic.N/AN/AN/AGoodStill good, moderate traffic.N/AN/AN/AArmpsonGoodFew potholes due to ageN/AN/AN/AGoodFew potholes due to ageN/AN/AN/APrGoodFew potholes due to ageN/AN/AN/APrGoodStill good, moderate traffic.N/AN/AN/APrGoodFew potholes due to ageN/AN/AN/APrGoodStill good, moderate traffic.N/AN/AN/AInklerFairShoulder damage due to ageN/AN/AN/AN(R 507)FairShoulder damage due to ageN/AN/AN/AN/ANDriveFairLittle shoulder damageN/AN/AN/AN/AN/AAdFairShoulder damage due to ageN/AN/AN/AN/AN/ANDriveFairShoulder damage due to ageN/AN/AN/AN/AN/AN/ANoulder damageNoulder damageN/AN/AN/AN/AN/AN/AN/ANoulder damageNoulder damageN/AN/AN/AN/AN/AN/A			portion of the road is rutted with numerous washboard areas.			
Road 404Poorgreat.N/AN/ARoad 520GoodFew potholes due to ageN/AN/AN/AGoodStill good, moderate traffic.N/AN/AN/AN/AGoodStill good, moderate traffic.N/AN/AN/AN/ArGoodFew potholes due to ageN/AN/AN/AN/AgoodFew potholes due to ageN/AN/AN/AN/AgoodFew potholes due to ageN/AN/AN/AN/AgoodFew potholes due to ageN/AN/AN/AN/AgoodStill good, moderate traffic.N/AN/AN/AN/AgoodFew potholes due to ageN/AN/AN/AN/AgrGoodStill good, moderate traffic.N/AN/AN/AgrGoodStill good, moderate traffic.N/AN/AN/AgrGoodShoulder damage due to ageN/AN/AN/An/CR 507)FairShoulder damage due to ageN/AN/AN/An/DriveFairLittle shoulder damageN/AN/AN/AadFairShoulder damage due to ageN/AN/An/DriveFairNuller damage due to ageN/AN/An/DriveFairNuller damage due to ageN/AN/AN/An/DriveFairNuller damage due			Many attempts have been made to repair, but traffic flow is too			
Road 520GoodFew potholes due to ageN/AN/AN/AGoodStill good, moderate traffic.N/AN/AN/AN/Ar ThompsonGoodFew potholes due to ageN/AN/AN/AGoodFew potholes due to ageN/AN/AN/AN/AerGoodFew potholes due to ageN/AN/AN/AerGoodStill good, moderate traffic.N/AN/AN/AerGoodFew potholes due to ageN/AN/AN/AerGoodStill good, moderate traffic.N/AN/AN/AerGoodStill good, moderate traffic.N/AN/AN/AerFairShoulder damage due to ageN/AN/AN/An/CR 507)FairShoulder damage due to ageN/AN/AN/AN/An/DriveFairLittle shoulder damage due to ageN/AN/AN/AN/AadFairShoulder damage due to ageN/AN/AN/AN/A					V/A	2.6
GoodStill good, moderate traffic.N/AN/AGoodStill good, moderate traffic.N/AN/AN/A/ ThompsonGoodFew potholes due to ageN/AN/AN/AgoodFew potholes due to ageN/AN/AN/AN/AarGoodFew potholes due to ageN/AN/AN/AarGoodStill good, moderate traffic.N/AN/AN/AarGoodStill good, moderate traffic.N/AN/AN/AarFairShoulder damage due to ageN/AN/AN/An/CR 507)FairShoulder damage due to ageN/AN/AN/An/DriveFairLittle shoulder damageN/AN/AN/AadFairShoulder damage due to ageN/AN/AN/A				_	V/A	0.6
GoodStill good, moderate traffic.N/AN/A/ ThompsonGoodFew potholes due to ageN/AN/AGoodFew potholes due to ageN/AN/AN/AerGoodFew potholes due to ageN/AN/AN/AerGoodStill good, moderate traffic.N/AN/AN/AerFairShoulder damage due to ageN/AN/AN/AinklerFairShoulder damage due to ageN/AN/AN/AfairShoulder damage due to ageN/AN/AN/AN/An/CR 507)FairLittle shoulder damage due to ageN/AN/AN/An/DriveFairLittle shoulder damageN/AN/AN/AN/AadFairShoulder damage due to ageN/AN/AN/AN/A					V/A	0.1
/ ThompsonGoodFew potholes due to ageN/AN/AGoodFew potholes due to ageN/AN/AN/AerGoodFew potholes due to ageN/AN/AN/AerGoodStill good, moderate traffic.N/AN/AN/AinklerFairShoulder damage due to ageN/AN/AN/AFairShoulder damage due to ageN/AN/AN/AfairShoulder damage due to ageN/AN/AN/An/CR 507)FairLittle shoulder damageN/AN/An/DriveFairLittle shoulder damageN/AN/AN/AadFairShoulder damage due to ageN/AN/AN/A					VA	0.1
GoodFew potholes due to ageN/AN/AgoodFew potholes due to ageN/AN/AarGoodStill good, moderate traffic.N/AN/AinklerFairShoulder damage due to ageN/AN/AFairShoulder damage due to ageN/AN/AN/AfairShoulder damage due to ageN/AN/AN/An/CR 507)FairShoulder damage due to ageN/AN/An/CR 507)FairLittle shoulder damageN/AN/An/DriveFairLittle shoulder damageN/AN/AadFairShoulder damage due to ageN/AN/A	Tommy Thompson			_		
GoodFew potholes due to ageN/AN/AGoodStill good, moderate traffic.N/AN/AFairShoulder damage due to ageN/AN/AFairShoulder damage due to ageN/AN/AFairShoulder damage due to ageN/AN/AFairShoulder damage due to ageN/AN/ADriveFairLittle shoulder damageN/AN/AFairLittle shoulder damageN/AN/ADriveFairShoulder damage due to ageN/AN/AFairLittle shoulder damageN/AN/AFairShoulder damage due to ageN/AN/A					1/A	0.5
GoodStill good, moderate traffic.N/AN/A(lerFairShoulder damage due to ageN/AN/AFairShoulder damage due to ageN/AN/AN/AFairShoulder damage due to ageN/AN/AN/ACR 507)FairLittle shoulder damageN/AN/AN/ADriveFairLittle shoulder damageN/AN/AN/AFairShoulder damageN/AN/AN/AFairShoulder damageN/AN/AN/A					J/A	0.2
Kler Fair Shoulder damage due to age N/A N/A   Fair Shoulder damage due to age N/A N/A N/A   Fair Shoulder damage due to age N/A N/A N/A   CR 507) Fair Little shoulder damage N/A N/A N/A   Drive Fair Little shoulder damage N/A N/A N/A   Fair Little shoulder damage N/A N/A N/A   Fair Little shoulder damage N/A N/A N/A   Fair Vittle shoulder damage N/A N/A N/A					J/A	0.1
Fair Shoulder damage due to age N/A N/A   Fair Shoulder damage due to age N/A N/A N/A   CR 507) Fair Little shoulder damage N/A N/A N/A   Drive Fair Little shoulder damage N/A N/A N/A   Fair Little shoulder damage N/A N/A N/A   Fair Shoulder damage due to age N/A N/A N/A					I/A	0.2
Fair Shoulder damage due to age N/A N/A   CR 507) Fair Little shoulder damage N/A N/A   Drive Fair Little shoulder damage N/A N/A   Fair Little shoulder damage N/A N/A   Fair Shoulder damage due to age N/A N/A					I/A	0.1
CR 507) Fair Little shoulder damage N/A N/A   Drive Fair Little shoulder damage N/A N/A   Fair Shoulder damage due to age N/A N/A N/A						0.3
Drive   Fair   Little shoulder damage   N/A   N/A     Fair   Shoulder damage due to age   N/A   N/A					I/A	0.1
Fair Shoulder damage due to age N/A N/A					I/A	0.3
					I/A	0.1

PRECINCT NO. 4

### ANNUAL ROAD REPORT


§

- 1. Condition of each road, culvert, and bridge in the precinct and the primary cause of any road, culvert or bridge degradation: See Attached Forms.
- Amount of money necessary for maintenance of the precinct roads during the next fiscal year: \$262,751.74
- 3. Number of traffic control devices in the precinct defaced or torn down: \_\_\_\_\_
- 4. Any new road that should be opened in the precinct: No
- Any bridges, culverts, or other improvements necessary to place the precinct roads in good condition, and the probable cost of the improvements: \$\_N/A\_\_\_\_

Submitted by the undersigned on this  $24^{\frac{14}{2}}$  day of  $\frac{1}{2}$ , 2014.

Commissioner Billy Ray Thompson \_\_\_\_\_, Precinct \_\_\_\_\_ Signature Alley Lay Thank

Unda Notary Public



Printed Name: Vida M. Simpson

My commission expires: July 14, 2015

COUNTY OF WINKLE	ER COMMISS	COUNTY OF WINKLER COMMISSIONERS' ROAD REPORT PRECINCT NUMBER: 4	4		
List of County Roads	<b>Road Condition</b>	Cause of Degradation	Culvert	Bridges	Length of
by Name and/or Number	(Good, Fair,		Condition	3	Road in 10th
	Poor)		(Good, Fair,	_	Miles
			Poor)	Fair, Poor)	
		West of SH 115, oil truck traffic tearing up pavement. East of			
County Road 207	Poor		N/A	N/A	0.0
		Ishow			
		destruction due to high truck traffic. Several mud holes. Signs			
County Road 401	Poor	-	N/A	N/A	7.8
		Caliche-numerous ruts, washboard areas and show			
		destruction due to high truck traffic. Several mud holes. Signs			
County Road 402	Poor		N/A	N/A	8.3
		Several rutted areas, mud holes and several areas of shoulder			
		erosion due to high heavy-weight truck traffic. Signs needed:			
County Road 403	Poor		N/A	N/A	4.1
		Paved portion is poor. Numerous cracks, potholes, and			
		shoulder deterioration. This is due to a very high rate of traffic			
		of all kinds (pick-ups, dump trucks, water and oil haulers, and			
		drilling equipment.) The pavement is coming apart in the		_	,
		middle and several loctions, the road base seems to be failing.			
		The caliche portion of the road is rutted with numerous			
		washboard areas. Many attempts have been made to repair,			4
County Road 404	Poor	but traffic low is too great.	N/A	N/A	12.5
		Caliche -severe ruts and washboard throughout entire road			
	-	due to heavy traffic (oil haulers). Caliche thin. Needs new CR			
County Road 405	Poor	405 sign.	N/A	N/A	1.1
		Heavy truck traffic due to oil and gas activity. 1.8 miles needs			
County Road 409	Fair	paving. (note - continuation of CR 209)	N/A  1	N/A	5.3
County Road 410	Fair	Moderate traffic, washboard areas. Need CR 410 sign.	N/A	N/A	1.3
County Road 526			N/A	N/A	1.7

A motion was made by Commissioner Neal and seconded by Commissioner Stevens to approve December, 2013 minutes; which motion became an order of the Court upon the following vote:

Ayes: Commissioners Stevens, Wolf, Neal and Thompson Noes: None

The Court received reports from Robin Hawkins, Director, regarding activities at the Senior Citizens Recreation Center; James Everett, Chief Paramedic, regarding the Emergency Medical Service, Bonnie Leck, County Judge, regarding 4-H activities and stock show and Billy Stevens, Commissioner, Precinct No. 1, regarding the golf course.

The Court heard Hospital Board of Control report from John Clark, Administrator, Winkler County Memorial Hospital, and reviewed financial information and monthly reports regarding Memorial Hospital.

A motion was made by Commissioner Neal and seconded by Commissioner Thompson to approve request of Ashley Lopez to use Recreation Center at County Park in Kermit for birthday party on Saturday, February 08, 2014; which motion became an order of the Court upon the following vote:

Ayes:Commissioners Stevens, Wolf, Neal and ThompsonNoes:None

A motion was made by Commissioner Wolf and seconded by Commissioner Neal to appoint Angie Sims, as Precinct No. 2 member to Hospital Board of Control for two-year term ending December 31, 2015; which motion became an order of the Court upon the following vote:

Ayes:Commissioners Stevens, Wolf, Neal and ThompsonNoes:None

A motion was made by Commissioner Wolf and seconded by Commissioner Stevens to approve request of Precinct No. 2 Commissioner to purchase 289D Skid Steer Loader for Area II Road and Bridge in the approximate amount of \$63,563.87 from budgeted capital expenditure funds; which motion became an order of the Court upon the following vote:

Ayes:Commissioners Stevens, Wolf, Neal and ThompsonNoes:None

A motion was made by Commissioner Thompson and seconded by Commissioner Neal to approve hospital bond payment in the amount of \$611,221.88 to The Bank of New York Mellon from budgeted funds; which motion became an order of the Court upon the following vote:

Ayes:Commissioners Stevens, Wolf, Neal and ThompsonNoes:None

A motion was made by Commissioner Thompson and seconded by Commissioner Neal to approve payment in the amount of \$240.00 for renewal of contract for maintenance of Xerox/WorkCentre M20/M20i copier at Winkler County Senior Center for January 01, 2014 through December 31, 2014; which motion became an order of the Court upon the following vote:

Ayes:Commissioners Stevens, Wolf, Neal and ThompsonNoes:None

A motion was made by Commissioner Stevens and seconded by Commissioner Neal to approve payment in the amount of \$7,214.67 to West Texas Water Well Service for repair of pumps and water well at Winkler County Golf Course from budgeted funds; which motion became an order of the Court upon the following vote:

Ayes:Commissioners Stevens, Wolf, Neal and ThompsonNoes:None

A motion was made by Commissioner Thompson and seconded by Commissioner Stevens to approve payment in the amount of \$659.00 to Guardian Security Solutions, LC for repeater for panic buttons at Probation Office from evaluation funds; which motion became an order of the Court upon the following vote:

A motion was made by Commissioner Neal and seconded by Commissioner Thompson to approve selection of Aquatic Recreational Specialties, L.P. as qualified design/build contractor and authorize pre-design scope of work evaluation for Area I Parks improvements; which motion became an order of the Court upon the following vote:

Ayes: Commissioners Stevens, Wolf, Neal and Thompson Noes: None

A motion was made by Commissioner Neal and seconded by Commissioner Thompson to receive Monthly Report of County Treasurer; which motion became an order of the Court upon the following vote:

Ayes:Commissioners Stevens, Wolf, Neal and ThompsonNoes:None

# WINKLER COUNTY TREASURER'S REPORT EULONDA EVEREST

31-Dec-13

	-			
Balances	\$	145,584.86		
REVENUE DEPOSITS	\$	2,915,521.45		
LESS SERVICE CHARGE	\$	80.00		
LESS BANK ERROR	\$	59.32		
LESS HOT CHECK	Ψ	J9.32		
Amount Paid				
Accounts Payable			¢	224 022 70
Payroll			\$ ¢	221,833.78
Jury			\$ \$	974,424.03
Fica			ф Ф	480.00
Wire Transfers-TDCJ			\$ \$	148,273.15
Child Support			.⊅ \$	59.32
Wire Transfers-Prognosis			φ	426.46
Wire Transfers-Tx Medical			\$	27 445 00
Wire Transfers-TCDRS			φ \$	37,445.00
Wire Transfers-CDARS			φ	150,000.00
AMOUNT TO BALANCE			\$	1,528,025.25
	\$	3,060,966.99	\$	3,060,966.99
		5 1 2	_	
	L	loude ou	crul	
	Eulon	da Everest, County	Treasure	er
STATE OF TEXAS COUNTY OF WINKLER				
COUNTY OF WINKLER				
SUBSCRIBED AND SWORN to be of JANUARY 2018	efore me	$e$ on the $\mathcal{I}$ da	ıy	
BRENDA L. BARRON NOTARY PUBLIC STATE OF TEXAS My Commission Expires 8-13-2015	 Winkler	<u>AlMdh K Y</u> County, Texas	ØMM	M

There were no park project claims or hospital software project claims for the Court to consider at this time.

A motion was made by Commissioner Stevens and seconded by Commissioner Thompson to approve payroll; which motion became an order of the Court upon the following vote:

Ayes:Commissioners Stevens, Wolf, Neal and ThompsonNoes:None

There were no line item adjustment(s) or budget amendment(s) for the Court to consider at this time.

A motion was made by Commissioner Neal and seconded by Commissioner Thompson to receive the following Monthly Reports from County Officials of fees earned and collected for the month of December, 2013;

	MONTHL	YREPORTS	
For the Month of	Janua	Y 2014	
Steve Taliaferro, Co Attorney Fee	-	Date	Anount
Bonnie Leck, County Judge			
Patti Franks, Tax Assessor for Dec	13	1-16-14	\$ 2420.76
Shethelia Reed, County Clerk			
Glenda Mixon, JP Precinct #2			
Sherry Terry, District Clerk			
DeLynn Trammell, JP Precinct #1			
George Keely, Sheriff			
Eric DeAnda, Probation			
Billy Stevens, Commissioner Precinct #1			
Robbie Wolf, Commissioner Precinct #2			
Randy Neal, Commissioner Precinct #3	<u> </u>		
Billy Ray Thompson, Commissioner Precinct	t #4		
Jeanna Willhelm, Auditor Investment			
Eulonda Everest, Treasurer			
Lee Wilson, Constable Pct # 2			
Richard Crow, Constable Pct #1			
			· · · · · · · · · · · · · · · · · · ·

which motion became an order of the Court upon the following vote:

Ayes: Commissioners Stevens, Wolf, Neal and Thompson Noes: None

A motion was made by Commissioner Neal and seconded by Commissioner Thompson to examine and approve bills over \$500.00 and place in line for payment; which motion became an order of the Court upon the following vote:

A motion was made by Commissioner Neal and seconded by Commissioner Stevens to approve claims against the County and pay as per list of vouchers submitted; which motion became an order of the Court upon the following vote:

Ayes:Commissioners Stevens, Wolf, Neal and ThompsonNoes:None

A motion was made by Commissioner Neal and seconded by Commissioner Stevens to adjourn the meeting; which motion became an order of the Court upon the following vote:

Ayes:Commissioners Stevens, Wolf, Neal and ThompsonNoes:None

MINUTES approved the \_\_\_\_\_day of \_\_\_\_\_, 20\_\_\_\_\_.

COUNTY CLERK